

NEW MEXICO ENVIRONMENT DEPARTMENT

GROUND WATER QUALITY BUREAU

PUBLIC INVOLVEMENT PLAN (PIP)



Facility Name:		Organ View Estates, LLC
Facility Location:		602 Weinrich Rd #13 Las Cruces, NM Section 20, Township 23S, Range 1E
County:		Doña Ana
Responsible Party:		Erick Schalk 602 Weinrich Road #13 Las Cruces, NM 88005
Agency:		Ground Water Quality Bureau Pollution Prevention Section
GWQB Action:		Permitting – Renewal and Modification DP-754
Bureau Contact:		Aracely Tellez, Environmental Scientist (505) 629-8864 Aracely.tellez@env.nm.gov or pps.general@env.nm.gov
		Main bureau telephone number: (505) 827-2900
EFFECTIVE DATE:	November	r 4, 2022
REVISION DATE:	N/A	
/s/ Jason Herman for		
Justin D. Ball, Chief		-

Ground Water Quality Bureau

Element 1 – Public Involvement Plan (PIP) Overview

The New Mexico Environment Department (NMED or Department), Ground Water Quality Bureau (Bureau) has developed this PIP for the application for renewal and modification of the Ground Water Discharge Permit for Organ View Estates. The permit for this facility is referred to as DP-754.

The purpose of this PIP is to plan for providing public participation opportunities and information that may be needed for the community to participate in the permitting process for this facility. This PIP identifies information about the community and resources needed by the Bureau to incorporate community participation activities into the decision-making process. This PIP is developed in accordance with the Department's *Public Participation Policy* (Policy 07-13 or Policy), and incorporates the requirements of the Policy, as well as applicable regulatory and statutory public participation requirements.

This PIP implements the "elements" set forth in the Policy. Those elements include:

- 1. An overview of the Public Involvement Plan for the community affected by the activity
- 2. Bureau contact names and contact information, specifically for Limited English Proficiency (LEP) language assistance services (e.g., translation, interpreters) or for disability accommodations
- 3. A summary of the regulatory public participation framework associated with discharge permits
- 4. A description of community/stakeholder groups based on results of a preliminary environmental justice (EJ) screening
- 5. Details about planned public outreach activities

In developing this PIP, community participation needs were assessed to ensure appropriate public outreach. This was accomplished by identifying whether there is a combination of environmental and demographic factors that may impact public participation (e.g., low-income community, minority community, LEP individuals, linguistically isolated households).

Public involvement associated with discharge permits occurs at different stages and in different forms. Public involvement activities required by statute or regulation are mandatory and subject to statutory or regulatory deadlines. Mandatory public involvement activities and associated time requirements relevant to this PIP are noted in the *Table of Mandated Public Involvement Activities* at the end of this PIP.

The Bureau plans to conduct the public involvement activities related to the permitting process outlined in the *Table of Public Involvement Activities* below. The activity timeline and dates are tentative and subject to change.

Table of Public Involvement Activities

Activity	Date
Application Notice (PN-1) See Table of Mandated Public Involvement Activities at the end of this PIP for details.	November 2022 (anticipated)
Placement of a hardcopy of the PIP in the local NMED office: NMED District III Office 2301 Entrada Del Sol 575-288-2050	November 2022
Notice of availability of draft permit (PN-2) See Table of Mandated Public Involvement Activities.	Within 60 days of determining the application is technically complete. Date to be determined.

All notices for upcoming meetings or hearings will include a statement that any person who requires assistance, an interpreter, or an auxiliary aid to participate in the process may contact a specifically identified Department person to request those services. Requested interpretation services during the meeting and accommodations or services for persons with disabilities will be arranged to the extent possible.

This PIP is a "living" document that may be amended for numerous reasons, including the consideration of public comments and feedback.

Element 2 – Bureau Contact Information

PIP Specific Contacts

The Bureau contact for this discharge permit is:

Aracely Tellez, Environmental Scientist
NMED Ground Water Quality Bureau
P.O. Box 5469, Santa Fe, NM 87502-5469
505-629-8864 / Aracely tellez@env.nm.gov/

505-629-8864 / Aracely.tellez@env.nm.gov/pps.general@env.nm.gov

Non-English Language Speaker Assistance

All public notices will contain a statement that non-English speakers may call the Bureau contact listed above and request language assistance in order to learn more about this permit or the permitting process. Arrangements may be made for document translation or interpretation related to the permitting process as necessary and as resources allow.

Individuals with Disabilities Assistance

All public notices will contain a statement that individuals with disabilities may call the Bureau contact listed above and request assistance needed to participate in activities associated with the permitting process.

The following information will be provided in public notices so that individuals who are deaf, hard of hearing, or have difficulty speaking on the phone can contact the Bureau and ask questions about the activity or proceeding: Telephone conversation assistance is available through Relay New Mexico at no charge for people who are deaf, hard of hearing, or have difficulty speaking on the phone, by calling 1-800-659-1779 (English); 1-800-327-1857 (Spanish); TTY users: 1-800-659-8331.

Websites

Outreach materials and notices will include links to the following website, where the Bureau's public notices and PIP information are posted:

Ground Water Quality Bureau – https://www.env.nm.gov/public-notices/

Element 3 – Regulatory Framework for Public Participation Related to the Permitting Process

The public participation regulatory framework associated with the permitting process is identified in the *Table of Mandated Public Involvement Activities* at the end of this PIP. The Table identifies activities subject to statutory or regulatory deadlines, the associated regulatory requirements, and the associated dates or time periods.

Element 4 – Description of Community/Stakeholder Groups Based on the EJSCREEN

EJSCREEN Summary

To provide for adequate public participation opportunities and meaningful involvement of persons in the permitting process, the affected communities must first be identified, informed about proposed environmental actions affecting the community, and invited to share their comments and concerns. The EJSCREEN tool developed by the U.S. Environmental Protection Agency (EPA) helps identify communities that are low income, have minority populations, and have limited English proficiency that may benefit from a variety of approaches for notification and outreach communication. This information is used to help plan for the community's involvement in the public process for environmental activities or actions. In addition to the EJSCREEN results, the Bureau may consider additional information such as the U.S. Census Bureau website or NMED's EJ Mapping Tool.

The Bureau considers the affected community to be those persons living within a 4-mile radius of the discharge site. The results of the EJSCREEN American Community Survey (ACS) Summary Report (attached to this PIP) are summarized in the table below.

EJSCREEN Results for the Affected Community

Total population	14,960	
Total number of households	5,285	
Percentage minority population	63%	
Percentage Hispanic population	58%	
Percentage of the population by race	Population reporting one race: White: .86% Black: .1% American Indian: .1% Asian: .1% Pacific Islander: .1% Some Other Race: .5%	
Total number of persons greater than the age of five who speak English "less than very well"	851	
Percentage of persons greater than the age of five who speak English "less than very well"	6%	
Total number of linguistically isolated households	203	
Percentage of linguistically isolated households (Total number of linguistically isolated households ÷ total number of households) X 100	3.8%	
Languages by percentage in linguistically isolated households	Spanish:	
Percent linguistically isolated population, New Mexico*:	5.1%	
Per capita income	\$27,390	
Per capita income, USA**	\$35,384	

^{*} U.S. Census Bureau. 2020 American Community Survey 5-Year Estimates, Table S1602. Limited English-Speaking Households.

https://data.census.gov/cedsci/table?q=S1602%3A%20LIMITED%20ENGLISH%20SPEAKING%20HOUSEHOLDS&g=0400000US35&tid=ACSST5Y2020.S1602 (date of access: 5/4/2022).

^{**} U.S. Census Bureau. 2020 American Community Survey 5-Year Estimates, Table B19301. Per Capita Income in the Past 12 Months (In 2020 Inflation-Adjusted Dollars).

https://data.census.gov/cedsci/table?q=per%20capita%20income&tid=ACSDT5Y2020.B19301. (Date of access: 5/4/2022).

Based on the EJSCREEN results regarding language proficiencies, the Bureau plans to conduct public outreach in accordance with the *Table of Mandated Public Involvement Activities* at the end of this PIP.

Element 5 – Detailed Actions and Outreach Activities with the Affected Public

Public involvement activities required by statute or regulation for this permitting action are listed in the *Table of Mandated Public Involvement Activities* at the end of this document.

Public Participation – Outreach Activities

The Bureau will conduct the following outreach activities during this permitting process:

- Placement of this PIP on the Bureau website and in nearby NMED field office
- Postal mailing and email notices
- Newspaper notices
- Notice posted on NMED website

Newspapers to be utilized in the notification process include:

- Statewide circulation (English): Albuquerque Journal
- Local circulation (English): Las Cruces Sun News Doña Ana

Local, state, and federal government agencies, tribal entities, land grant officials and colonias will be notified about the permitting process. A list of the agencies and officials notified can be provided upon request.

Indian Tribes, Pueblos and Nations will be notified about the permitting action through the contacts maintained by the Indian Affairs Department at the following URLs:

https://www.iad.state.nm.us/pueblo-tribes-and-nations/pueblos/ https://www.iad.state.nm.us/pueblo-tribes-and-nations/navajo/ https://www.iad.state.nm.us/pueblo-tribes-and-nations/apaches/

Because of the proximity of Fairacres Colonia, Picacho Colonia, and Mesilla Civil Colony Land Grant a courtesy email will be sent to the applicable NM Council of Government of Fairacres Colonia, Picacho Colonia, and Mesilla Civil Colony Land Grant.

Timelines and methods for submitting public comments are specified in the *Table of Mandated Public Involvement Activities*. Final discharge permit documents will be available from the Bureau's contact identified in Element 2 of this PIP.

Postal Mailing or E-Mailing of Notices to Persons on the Facility-Specific Mailing List

The Bureau solicits the names and contact information of interested parties with all public notices. The Bureau maintains those names on a Facility-Specific Mailing List and provides the individuals

Page | 5
Template Version 2022-10-18

with information about regulatory activities for the facility. Individuals, organizations, and other interested parties are added to the mailing list as requested. All public notices will contain a statement directing interested individuals to contact the Bureau contact for this permit if they want to be added to the facility specific mailing list.

Other means of outreach such as fliers announcing public comment periods and/or public meetings or hearings may be posted in locations throughout the community (e.g., local businesses, schools, libraries) and on the Department's website, at the Bureau's discretion after consideration of public interest and input.

PIP Contingency Plan

During a public health emergency or other unforeseen event outside the control of the Department, the Department will make every effort to ensure the public remains involved in and informed of the decision making and permit processes. The purpose of this PIP Contingency Plan is in part to address circumstances when public spaces are closed because of potential human exposure risks. The Department will attempt to identify and utilize alternate methods of document delivery to the public and public viewing when conventional methods and locations are unavailable. When it is unsafe to utilize the physical PIP and document repositories, the Department will consider utilizing electronic delivery methods deemed appropriate for the permitting action. While operating under the PIP Contingency Plan, the PN-2 will include a statement specifying that the PIP Contingency Plan is in effect and that, "instead of placing a copy of the PIP for this permitting action in a public location, NMED will make the PIP available to the community by sending the PIP by email or US mail to any community member requesting a copy. An individual may request a copy of the PIP utilizing the Bureau contact information in this public notice. When making such a request, please specify how you would like the document delivered. If you request a copy of a PIP, you will receive a revised PIP should the PIP be updated in the future." During the times of potential human exposure risks and the resultant implementation of this PIP Contingency Plan, public meetings and hearings will only be held when or through means by which the Department can ensure the public's health and safety and this PIP can be fully adhered to.

Attachments A copy of the EJSCREEN ACS Summary Report, and a map showing the area evaluated

Table of Mandated Public Involvement Activities

Activity	Dates
Application Notice (PN-1): The first notice of the Bureau's receipt of the permit application – applicant's obligations at 20.6.2.3108.B and C NMAC – Bureau's obligations at 20.6.2.3108.E NMAC • Newspaper display ads (PN-1 synopsis in English and Spanish)- Applicant obligation • NMED website https://www.env.nm.gov/public-notices/ • Notice to government agencies • Notice to interested parties	Within 30 days of the department deeming the application administratively complete
Permit Notice (PN-2): Notice to the public of the availability of a draft permit for a 30-day review and comment period – the notice will outline the process for requesting a public hearing – obligation at 20.6.2.3108.H through J NMAC • NMED website https://www.env.nm.gov/public-notices/ • Newspaper legal ads • Notification of interested parties • Notice to government agencies • Notice to Indian Tribes, Pueblos and Nations	Within 60 days of the department determining the application is technically complete and drafting a permit.
Public Hearing Notice (if required): Upon the Department's determination that there is substantial public interest in the permit – obligation at 20.6.2.3108.M NMAC. Notice includes information on how to participate in the hearing, and how to request an interpreter or auxiliary aid if needed. • NMED website https://www.env.nm.gov/public-notices/ • Newspapers • Notice to interested parties • Notice to government agencies • Notice to Indian Tribes, Pueblos and Nations	Notice of the hearing shall occur at least 30 days prior to the hearing.
Response to Comments (if comments received): Upon the Secretary's decision regarding issuance of a discharge permit – obligation at 20.6.2.3109.B NMAC. The Response to Comments shall specify which provisions, if any, in the draft permit were changed and the reasons for the change, and shall briefly describe and respond to all significant comments on the draft permit raised during the public comment period or at any hearing. The Secretary shall notify persons who participated in the permitting action by mail or email of the	Response is issued 30 days after the administrative record is complete and all required information is available

action taken and the reasons for such action and shall include	
a copy of the Response to Comments.	



EJSCREEN ACS Summary Report



Location: User-specified polygonal location

Ring (buffer): 4-miles radius

Description: DP-754 Organ View Estates

Summary of ACS Estimates	2016 - 2020
Population	14,960
Population Density (per sq. mile)	330
People of Color Population	9,455
% People of Color Population	63%
Households	5,285
Housing Units	6,003
Housing Units Built Before 1950	356
Per Capita Income	27,390
Land Area (sq. miles) (Source: SF1)	45.35
% Land Area	100%
Water Area (sq. miles) (Source: SF1)	0.03
% Water Area	0%

	2016 - 2020 ACS Estimates	Percent	MOE (±)
Population by Race			
Total	14,960	100%	782
Population Reporting One Race	14,172	95%	1,571
White	12,814	86%	767
Black	126	1%	74
American Indian	222	1%	86
Asian	171	1%	167
Pacific Islander	110	1%	143
Some Other Race	729	5%	334
Population Reporting Two or More Races	787	5%	498
Total Hispanic Population	8,699	58%	696
Total Non-Hispanic Population	6,261		
White Alone	5,505	37%	424
Black Alone	76	1%	39
American Indian Alone	190	1%	84
Non-Hispanic Asian Alone	72	0%	69
Pacific Islander Alone	110	1%	143
Other Race Alone	0	0%	13
Two or More Races Alone	307	2%	158
Population by Sex			
Male	7,276	49%	486
Female	7,683	51%	577
Population by Age			
Age 0-4	816	5%	185
Age 0-17	3,292	22%	537
Age 18+	11,668	78%	378
Age 65+	2,795	19%	238

Data Note: Detail may not sum to totals due to rounding. Hispanic population can be of any race. N/A means not available. **Source:** U.S. Census Bureau, American Community Survey (ACS) 2016 - 2020 ·

October 25, 2022 1/3



EJSCREEN ACS Summary Report



Location: User-specified polygonal location

Ring (buffer): 4-miles radius

Description: DP-754 Organ View Estates

	2016 - 2020 ACS Estimates	Percent	MOE (±)
Population 25+ by Educational Attainment			
Total	9,671	100%	446
Less than 9th Grade	511	5%	159
9th - 12th Grade, No Diploma	1,013	10%	131
High School Graduate	1,899	20%	213
Some College, No Degree	2,265	23%	185
Associate Degree	769	8%	144
Bachelor's Degree or more	3,213	33%	324
Population Age 5+ Years by Ability to Speak English			
Total	14,144	100%	717
Speak only English	9,761	69%	585
Non-English at Home ¹⁺²⁺³⁺⁴	4,383	31%	401
¹ Speak English "very well"	3,532	25%	372
² Speak English "well"	418	3%	122
³ Speak English "not well"	351	2%	195
⁴Speak English "not at all"	82	1%	41
3+4Speak English "less than well"	433	3%	196
²⁺³⁺⁴ Speak English "less than very well"	851	6%	196
Linguistically Isolated Households*			
Total	203	100%	63
Speak Spanish	200	99%	62
Speak Other Indo-European Languages	1	1%	13
Speak Asian-Pacific Island Languages	2	1%	13
Speak Other Languages	0	0%	13
Households by Household Income			
Household Income Base	5,285	100%	268
< \$15,000	574	11%	145
\$15,000 - \$25,000	769	15%	124
\$25,000 - \$50,000	973	18%	157
\$50,000 - \$75,000	1,041	20%	269
\$75,000 +	1,928	36%	214
Occupied Housing Units by Tenure	·		
Total	5,285	100%	268
Owner Occupied	3,626	69%	217
Renter Occupied	1,659	31%	272
Employed Population Age 16+ Years	.,500	0.70	=, =
Total			
	12,062	100%	609
In Labor Force	12,062 6,064	100% 50%	609 422
In Labor Force Civilian Unemployed in Labor Force	,		

Data Note: Datail may not sum to totals due to rounding. Hispanic population can be of anyrace.

N/A means not available. **Source:** U.S. Census Bureau, American Community Survey (ACS)

October 25, 2022 2/3

^{*}Households in which no one 14 and over speaks English "very well" or speaks English only.



EJSCREEN ACS Summary Report



Location: User-specified polygonal location

Ring (buffer): 4-miles radius

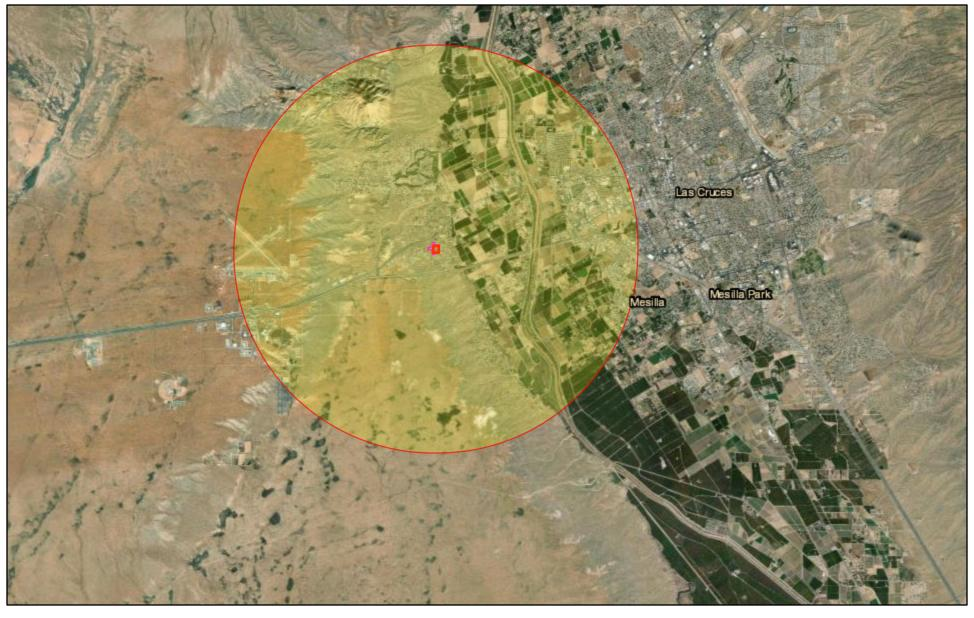
Description: DP-754 Organ View Estates

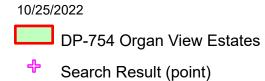
	2016 - 2020 ACS Estimates	Percent	MOE (±)
Population by Language Spoken at Home*			
Total (persons age 5 and above)	14,872	100%	767
English	10,128	68%	764
Spanish	4,586	31%	422
French, Haitian, or Cajun	11	0%	19
German or other West Germanic	54	0%	46
Russian, Polish, or Other Slavic	6	0%	17
Other Indo-European	13	0%	19
Korean	0	0%	13
Chinese (including Mandarin, Cantonese)	24	0%	69
Vietnamese	6	0%	17
Tagalog (including Filipino)	6	0%	15
Other Asian and Pacific Island	11	0%	30
Arabic	0	0%	13
Other and Unspecified	26	0%	27
Total Non-English	4,744	32%	1,058


Data Note: Detail may not sum to totals due to rounding. Hispanic popultion can be of any race. N/A means not available. **Source:** U.S. Census Bureau, American Community Survey (ACS) 2016 - 2020. *Population by Language Spoken at Home is available at the census tract summary level and up.

October 25, 2022 3/3

DP-754 Organ View Estates







Esri, HERE, Garmin, Earthstar Geographics