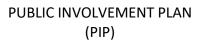


Justin D. Ball, Chief

**Ground Water Quality Bureau** 

## **NEW MEXICO ENVIRONMENT DEPARTMENT**

## GROUND WATER QUALITY BUREAU





Facility Name:	New Mexico Water Service Company Sludge Disposal Site
Facility Location:	Latitude 34°39'21.067"; Longitude 106°40'52.001" Belen, NM Tomé Land Grant, Township 5N, Range 2E and Township 5N, Range 3E
County:	Valencia
Responsible Party:	Cynthia Apodaca, General Manager New Mexico Water Service Company 401 Horner Street Rio Communities, New Mexico 87002
Agency:	Ground Water Quality Bureau Pollution Prevention Section
GWQB Action:	Permitting - Renewal DP-529
Bureau Contact:	Gerald Knutson, Environmental Scientist & Specialist A (505) 660-7189 gerald.knutson@env.nm.gov or pps.general@env.nm.gov  Main bureau telephone number: (505) 827-2900
EFFECTIVE DATE:	October 24, 2022
REVISION DATE:	N/A
/s/ Jason Herman for	

## Element 1 – Public Involvement Plan (PIP) Overview

The New Mexico Environment Department (NMED or Department), Ground Water Quality Bureau (Bureau) has developed this PIP for the application for renewal of the Ground Water Discharge Permit for the New Mexico Water Service Company Sludge Disposal Site. The permit for this facility is referred to as DP-529.

The purpose of this PIP is to plan for providing public participation opportunities and information that may be needed for the community to participate in the permitting process for this facility. This PIP identifies information about the community and resources needed by the Bureau to incorporate community participation activities into the decision-making process. This PIP is developed in accordance with the Department's *Public Participation Policy* (Policy 07-13 or Policy), and incorporates the requirements of the Policy, as well as applicable regulatory and statutory public participation requirements.

This PIP implements the "elements" set forth in the Policy. Those elements include:

- 1. An overview of the Public Involvement Plan for the community affected by the activity
- 2. Bureau contact names and contact information, specifically for Limited English Proficiency (LEP) language assistance services (e.g., translation, interpreters) or for disability accommodations
- 3. A summary of the regulatory public participation framework associated with discharge permits
- 4. A description of community/stakeholder groups based on results of a preliminary environmental justice (EJ) screening
- 5. Details about planned public outreach activities

In developing this PIP, community participation needs were assessed to ensure appropriate public outreach. This was accomplished by identifying whether there is a combination of environmental and demographic factors that may impact public participation (e.g., low-income community, minority community, LEP individuals, linguistically isolated households).

Public involvement associated with discharge permits occurs at different stages and in different forms. Public involvement activities required by statute or regulation are mandatory and subject to statutory or regulatory deadlines. Mandatory public involvement activities and associated time requirements relevant to this PIP are noted in the *Table of Mandated Public Involvement Activities* at the end of this PIP.

The Bureau plans to conduct the public involvement activities related to the permitting process outlined in the *Table of Public Involvement Activities* below. The activity timeline and dates are tentative and subject to change.

#### **Table of Public Involvement Activities**

Activity	Date
Application Notice (PN-1) See Table of Mandated Public Involvement	November 2022
Activities at the end of this PIP for details.	
Placement of a hardcopy of the PIP in the local	October 2022
NMED office:	
NMED Los Lunas Field Office	
1052 Main NE, Suite C	
Los Lunas, New Mexico 87031	
(505) 841-5280	
Notice of availability of draft permit (PN-2)	Within 60 days of determining the
See Table of Mandated Public Involvement	application is technically complete.
Activities.	Date to be determined.

All notices for upcoming meetings or hearings will include a statement that any person who requires assistance, an interpreter, or an auxiliary aid to participate in the process may contact a specifically identified Department person to request those services. Requested interpretation services during the meeting and accommodations or services for persons with disabilities will be arranged to the extent possible.

This PIP is a "living" document that may be amended for numerous reasons, including the consideration of public comments and feedback.

#### Element 2 – Bureau Contact Information

#### **PIP Specific Contacts**

The Bureau contact for this discharge permit is:

Gerald Knutson, Environmental Scientist & Specialist A NMED Ground Water Quality Bureau P.O. Box 5469, Santa Fe, NM 87502-5469 (505) 660-7189 / gerald.knutson@env.nm.gov / pps.general@env.nm.gov

## Non-English Language Speaker Assistance

All public notices will contain a statement that non-English speakers may call the Bureau contact listed above and request language assistance in order to learn more about this permit or the permitting process. Arrangements may be made for document translation or interpretation related to the permitting process as necessary and as resources allow.

#### **Individuals with Disabilities Assistance**

All public notices will contain a statement that individuals with disabilities may call the Bureau contact listed above and request assistance needed to participate in activities associated with the permitting process.

The following information will be provided in public notices so that individuals who are deaf, hard of hearing, or have difficulty speaking on the phone can contact the Bureau and ask questions about the activity or proceeding: Telephone conversation assistance is available through Relay New Mexico at no charge for people who are deaf, hard of hearing, or have difficulty speaking on the phone, by calling 1-800-659-1779 (English); 1-800-327-1857 (Spanish); TTY users: 1-800-659-8331.

#### Websites

Outreach materials and notices will include links to the following website, where the Bureau's public notices and PIP information are posted:

Ground Water Quality Bureau – <a href="https://www.env.nm.gov/public-notices/">https://www.env.nm.gov/public-notices/</a>

# Element 3 – Regulatory Framework for Public Participation Related to the Permitting Process

The public participation regulatory framework associated with the permitting process is identified in the *Table of Mandated Public Involvement Activities* at the end of this PIP. The Table identifies activities subject to statutory or regulatory deadlines, the associated regulatory requirements, and the associated dates or time periods.

# Element 4 – Description of Community/Stakeholder Groups Based on the EJSCREEN

#### **EJSCREEN Summary**

To provide for adequate public participation opportunities and meaningful involvement of persons in the permitting process, the affected communities must first be identified, informed about proposed environmental actions affecting the community, and invited to share their comments and concerns. The EJSCREEN tool developed by the U.S. Environmental Protection Agency (EPA) helps identify communities that are low income, have minority populations, and have limited English proficiency that may benefit from a variety of approaches for notification and outreach communication. This information is used to help plan for the community's involvement in the public process for environmental activities or actions. In addition to the EJSCREEN results, the Bureau may consider additional information such as the U.S. Census Bureau website or NMED's EJ Mapping Tool.

The Bureau considers the affected community to be those persons living within a 4-mile radius of the discharge site. The results of the EJSCREEN American Community Survey (ACS) Summary Report (attached to this PIP) are summarized in the table below.

**EJSCREEN Results for the Affected Community** 

Total population	5,444
Total number of households	2,270
Percentage minority population	55%
Percentage Hispanic population	50%
Percentage of the population by race	Population reporting one race:         White:       80%         Black:       2%         American Indian:       2%         Asian:       0%         Pacific Islander:       0%         Some Other Race:       14%
Total number of persons greater than the age of five who speak English "less than very well"	122
Percentage of persons greater than the age of five who speak English "less than very well"	2%
Total number of linguistically isolated households	49
Percentage of linguistically isolated households (Total number of linguistically isolated households ÷ total number of households) X 100	2.2%
Languages by percentage in linguistically isolated households	Spanish:
Percent linguistically isolated population, New Mexico*:	5.1%
Per capita income	\$21,082
Per capita income, USA**	\$35,384

<sup>\*</sup> U.S. Census Bureau. 2020 American Community Survey 5-Year Estimates, Table S1602. Limited English-Speaking Households.

https://data.census.gov/cedsci/table?q=S1602%3A%20LIMITED%20ENGLISH%20SPEAKING%20HOUSEHOLDS&g=0400000US35&tid=ACSST5Y2020.S1602 (date of access: <math>5/4/2022).

https://data.census.gov/cedsci/table? q=per%20 capita%20 income&tid=ACSDT5Y2020.B19301. (Date of access: 5/4/2022).

<sup>\*\*</sup> U.S. Census Bureau. 2020 American Community Survey 5-Year Estimates, Table B19301. Per Capita Income in the Past 12 Months (In 2020 Inflation-Adjusted Dollars).

Based on the EJSCREEN results regarding language proficiencies, the Bureau plans to conduct public outreach in accordance with the *Table of Mandated Public Involvement Activities* at the end of this PIP.

#### Element 5 – Detailed Actions and Outreach Activities with the Affected Public

Public involvement activities required by statute or regulation for this permitting action are listed in the *Table of Mandated Public Involvement Activities* at the end of this document.

#### **Public Participation – Outreach Activities**

The Bureau will conduct the following outreach activities during this permitting process:

- Placement of this PIP on the Bureau website and in nearby NMED field office
- Postal mailing and email notices
- Newspaper notices
- Notice posted on NMED website

Newspapers to be utilized in the notification process include:

- Statewide circulation (English): Albuquerque Journal
- Local circulation (English): Valencia County New Bulletin Valencia County

Local, state, and federal government agencies, tribal entities, land grant officials and colonias will be notified about the permitting process. A list of the agencies and officials notified can be provided upon request.

Indian Tribes, Pueblos and Nations will be notified about the permitting action through the contacts maintained by the Indian Affairs Department at the following URLs:

https://www.iad.state.nm.us/pueblo-tribes-and-nations/pueblos/ https://www.iad.state.nm.us/pueblo-tribes-and-nations/navajo/ https://www.iad.state.nm.us/pueblo-tribes-and-nations/apaches/

Because of the proximity of the Tomé Land Grant, a courtesy email will be sent to the manager of Tomé Land Grant.

Timelines and methods for submitting public comments are specified in the *Table of Mandated Public Involvement Activities*. Final discharge permit documents will be available from the Bureau's contact identified in Element 2 of this PIP.

#### Postal Mailing or E-Mailing of Notices to Persons on the Facility-Specific Mailing List

The Bureau solicits the names and contact information of interested parties with all public notices. The Bureau maintains those names on a Facility-Specific Mailing List and provides the individuals with information about regulatory activities for the facility. Individuals, organizations, and other interested parties are added to the mailing list as requested. All public notices will contain a statement directing interested individuals to contact the Bureau contact for this permit if they want to be added to the facility specific mailing list.

Other means of outreach such as fliers announcing public comment periods and/or public meetings or hearings may be posted in locations throughout the community (e.g., local businesses, schools, libraries) and on the Department's website, at the Bureau's discretion after consideration of public interest and input.

### **PIP Contingency Plan**

During a public health emergency or other unforeseen event outside the control of the Department, the Department will make every effort to ensure the public remains involved in and informed of the decision making and permit processes. The purpose of this PIP Contingency Plan is in part to address circumstances when public spaces are closed because of potential human exposure risks. The Department will attempt to identify and utilize alternate methods of document delivery to the public and public viewing when conventional methods and locations are unavailable. When it is unsafe to utilize the physical PIP and document repositories, the Department will consider utilizing electronic delivery methods deemed appropriate for the permitting action. While operating under the PIP Contingency Plan, the PN-2 will include a statement specifying that the PIP Contingency Plan is in effect and that, "instead of placing a copy of the PIP for this permitting action in a public location, NMED will make the PIP available to the community by sending the PIP by email or US mail to any community member requesting a copy. An individual may request a copy of the PIP utilizing the Bureau contact information in this public notice. When making such a request, please specify how you would like the document delivered. If you request a copy of a PIP, you will receive a revised PIP should the PIP be updated in the future." During the times of potential human exposure risks and the resultant implementation of this PIP Contingency Plan, public meetings and hearings will only be held when or through means by which the Department can ensure the public's health and safety and this PIP can be fully adhered to.

#### **Attachments**

A copy of the EJSCREEN ACS Summary Report, and a map showing the area evaluated

### **Table of Mandated Public Involvement Activities**

Activity	Dates
Application Notice (PN-1): The first notice of the Bureau's receipt of the permit application – applicant's obligations at 20.6.2.3108.B and C NMAC – Bureau's obligations at 20.6.2.3108.E NMAC	Within 30 days of the department deeming the application administratively complete
<ul> <li>Newspaper display ads (PN-1 synopsis¹ in English and Spanish)- Applicant obligation</li> <li>NMED website         https://www.env.nm.gov/public-notices/     </li> <li>Notice to government agencies</li> <li>Notice to interested parties</li> </ul>	
Permit Notice (PN-2): Notice to the public of the availability of a draft permit for a 30-day review and comment period – the notice will outline the process for requesting a public hearing – obligation at 20.6.2.3108.H through J NMAC	Within 60 days of the department determining the application is technically complete and drafting a permit.
<ul> <li>NMED website         <ul> <li>https://www.env.nm.gov/public-notices/</li> </ul> </li> <li>Newspaper legal ads</li> <li>Notification of interested parties</li> <li>Notice to government agencies</li> <li>Notice to Indian Tribes, Pueblos and Nations</li> </ul>	
Public Hearing Notice (if required): Upon the Department's determination that there is substantial public interest in the permit – obligation at 20.6.2.3108.M NMAC. Notice includes information on how to participate in the hearing, and how to request an interpreter or auxiliary aid if needed.	Notice of the hearing shall occur at least 30 days prior to the hearing.
<ul> <li>NMED website         <ul> <li>https://www.env.nm.gov/public-notices/</li> </ul> </li> <li>Newspapers</li> <li>Notice to interested parties</li> <li>Notice to government agencies</li> <li>Notice to Indian Tribes, Pueblos and Nations</li> </ul>	
Response to Comments (if comments received): Upon the Secretary's decision regarding issuance of a discharge permit – obligation at 20.6.2.3109.B NMAC. The Response to Comments shall specify which provisions, if any, in the draft permit were changed and the reasons for the change and shall briefly describe and respond to all significant comments on the	Response is issued 30 days after the administrative record is complete and all required information is available

<sup>&</sup>lt;sup>1</sup> Suitable for display, the abbreviated format of the PN-1 synopsis does not contain all the information provided by a full public notice, e.g., language assistance or non-discrimination information.

Page | 7
Template Version 2022-08-22

draft permit raised during the public comment period or at any hearing. The Secretary shall notify persons who participated in the permitting action by mail or email of the action taken and the reasons for such action and shall include	
a copy of the Response to Comments.	



# **EJSCREEN ACS Summary Report**



Location: User-specified point center at 34.657571, -106.678205

Ring (buffer): 4-miles radius
Description: DP-529

Summary of ACS Estimates	2015 - 2019
Population	5,444
Population Density (per sq. mile)	128
People of Color Population	2,996
% People of Color Population	55%
Households	2,270
Housing Units	2,461
Housing Units Built Before 1950	35
Per Capita Income	21,082
Land Area (sq. miles) (Source: SF1)	42.66
% Land Area	100%
Water Area (sq. miles) (Source: SF1)	0.02
% Water Area	0%

70 Trace: 7 Trea			
	2015 - 2019 <b>ACS Estimates</b>	Percent	MOE (±)
Population by Race			
Total	5,444	100%	526
Population Reporting One Race	5,411	99%	1,182
White	4,365	80%	510
Black	125	2%	103
American Indian	131	2%	83
Asian	25	0%	49
Pacific Islander	0	0%	12
Some Other Race	764	14%	425
Population Reporting Two or More Races	34	1%	99
Total Hispanic Population	2,715	50%	499
Total Non-Hispanic Population	2,729		
White Alone	2,449	45%	281
Black Alone	121	2%	87
American Indian Alone	124	2%	83
Non-Hispanic Asian Alone	25	0%	49
Pacific Islander Alone	0	0%	12
Other Race Alone	5	0%	24
Two or More Races Alone	5	0%	60
Population by Sex			
Male	2,624	48%	299
Female	2,820	52%	340
Population by Age			
Age 0-4	260	5%	131
Age 0-17	1,168	21%	194
Age 18+	4,276	79%	330
Age 65+	1,414	26%	153

October 03, 2022 1/3



# **EJSCREEN ACS Summary Report**



Location: User-specified point center at 34.657571, -106.678205

Ring (buffer): 4-miles radius
Description: DP-529

	2015 - 2019 <b>ACS Estimates</b>	Percent	MOE (±)
Population 25+ by Educational Attainment			
Total	3,914	100%	338
Less than 9th Grade	42	1%	48
9th - 12th Grade, No Diploma	406	10%	162
High School Graduate	1,268	32%	199
Some College, No Degree	1,246	32%	256
Associate Degree	372	9%	113
Bachelor's Degree or more	581	15%	113
Population Age 5+ Years by Ability to Speak English			
Total	5,184	100%	524
Speak only English	4,382	85%	448
Non-English at Home <sup>1+2+3+4</sup>	802	15%	223
<sup>1</sup> Speak English "very well"	680	13%	171
<sup>2</sup> Speak English "well"	65	1%	54
<sup>3</sup> Speak English "not well"	49	1%	70
⁴Speak English "not at all"	9	0%	38
3+4Speak English "less than well"	58	1%	70
<sup>2+3+4</sup> Speak English "less than very well"	122	2%	77
Linguistically Isolated Households*			
Total	49	100%	55
Speak Spanish	49	100%	54
Speak Other Indo-European Languages	0	0%	12
Speak Asian-Pacific Island Languages	0	0%	12
Speak Other Languages	0	0%	12
Households by Household Income			
Household Income Base	2,270	100%	179
< \$15,000	444	20%	164
\$15,000 - \$25,000	382	17%	115
\$25,000 - \$50,000	617	27%	127
\$50,000 - \$75,000	319	14%	106
\$75,000 +	508	22%	125
Occupied Housing Units by Tenure			
Total	2,270	100%	179
Owner Occupied	1,761	78%	140
Renter Occupied	509	22%	145
Employed Population Age 16+ Years			
Total	4,453	100%	438
In Labor Force	2,277	51%	299
Civilian Unemployed in Labor Force	97	2%	128
Not In Labor Force	2,176	49%	261

Data Note: Datail may not sum to totals due to rounding. Hispanic population can be of anyrace.

N/A means not available. **Source:** U.S. Census Bureau, American Community Survey (ACS)

October 03, 2022 2/3

<sup>\*</sup>Households in which no one 14 and over speaks English "very well" or speaks English only.



# **EJSCREEN ACS Summary Report**



Location: User-specified point center at 34.657571, -106.678205

Ring (buffer): 4-miles radius Description: DP-529

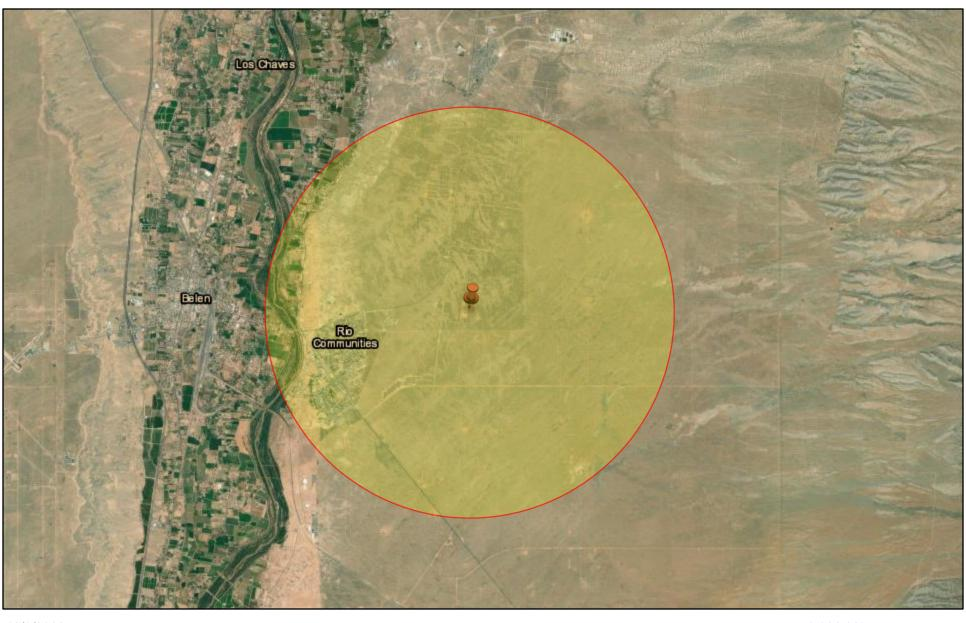
	ACS Estimates		MOE (±)
ulation by Language Spoken at Home*			
al (persons age 5 and above)	5,461	100%	279
English	4,559	83%	368
Spanish	890	16%	314
French	2	0%	12
French Creole	N/A	N/A	N/A
Italian	N/A	N/A	N/A
Portuguese	N/A	N/A	N/A
German	3	0%	1:
Yiddish	N/A	N/A	N/A
Other West Germanic	N/A	N/A	N/
Scandinavian	N/A	N/A	N/
Greek	N/A	N/A	N/
Russian	N/A	N/A	N/
Polish	N/A	N/A	N/.
Serbo-Croatian	N/A	N/A	N/
Other Slavic	N/A	N/A	N/
Armenian	N/A	N/A	N/
Persian	N/A	N/A	N/
Gujarathi	N/A	N/A	N/
Hindi	N/A	N/A	N/
Urdu	N/A	N/A	N/
Other Indic	N/A	N/A	N/
Other Indo-European	0	0%	1
Chinese	0	0%	1
Japanese	N/A	N/A	N/
Korean	0	0%	1
Mon-Khmer, Cambodian	N/A	N/A	N/
Hmong	N/A	N/A	N/
Thai	N/A	N/A	N/
Laotian	N/A	N/A	N/
Vietnamese	0	0%	1
Other Asian	6	0%	2
Tagalog	0	0%	1
Other Pacific Island	N/A	N/A	N/
Navajo	N/A	N/A	N/
Other Native American	N/A	N/A	N/
Hungarian	N/A	N/A	N/
Arabic	0	0%	1
Hebrew	N/A	N/A	N/
African	N/A	N/A	N/
Other and non-specified	0	0%	1
Total Non-English	901	17%	41

**Data Note:** Detail may not sum to totals due to rounding. Hispanic popultion can be of any race. N/A means not available. **Source:** U.S. Census Bureau, American Community Survey (ACS) 2015 - 2019.

\*Population by Language Spoken at Home is available at the census tract summary level and up.

October 03, 2022 3/3


# DP-529



10/3/2022



DP-529



Esri, HERE, Garmin, Earthstar Geographics